## INTERNATIONAL JOURNAL OF GEOMATICS AND GEOSCIENCES Volume 2, No 2, 2011

© Copyright 2010 All rights reserved Integrated Publishing services

Case study ISSN 0976 – 4380

### Property formation-Change in land related legal document

TAN Liat Choon, Khadijah Binti HUSSIN Universiti Teknologi Malaysia, Faculty of Geoinformation and Real Estate, 81310, Skudai, Johor, Malaysia tanliatchoon@gmail.com

### **ABSTRACT**

In Malaysia, the cadastral system that has served us for more than a century may not be able to continue doing so due to the lack of an advanced level of legal and technical framework. It would appear, therefore, that the legal institutions needed to be further improved to enforce land law satisfactorily. In view of the current Malaysian Cadastral System, the main task of this research is to reformulate, further improve and enhance the usefulness of the existing cadastral system and title registration of multi-layer properties. To realize this, the objectives of this research are to examine the rights of land and property that dimension above, on and below the ground surface as provided by the National Land Code 1965 (Act 56), Strata Title Act 1985 (Act 318), the Building and Common Property (Maintenance and Management) Act 2007 (Act 663), Certified Plan and Document of Title, and to make recommendations for changes to facilitate a modern Malaysian Cadastral and Land Administration Systems.

Keywords: 3D, Property rights, Cadastre, Land, Administration, Registration

### 1. Introduction

3D properties can divide into public ownership, common ownership, management ownership and private ownership, the main problem is to clearly define and protect the rights in 3D properties. Traditionally, the Malaysian Cadastral System consists of different structures. Where, the jurisdiction for land registration is under the administration of the state government while cadastral survey and mapping is under the federal government and is managed by different government authorities. It was generally felt that, there should be one, and only one, authority conferred with the power to grant and authenticate land titles. There was concern that the security of tenures could otherwise be jeopardized.

In Malaysia, there is a lack of proper legislation regarding 3D property in land and cadastral law to cater for the registration of any related legal and technical aspects. In this study, feedback obtained from the questionnaires showed that 72% of the respondents were of the opinion that there was no land law which incorporated the right for people to hold and dispose of private rights in land in a 3D environment. Many conflicts seem to exist between laws and statutes with the current cadastral status. Therefore, the rights associated with this registration should be clear in the registry titles issued. About one-third of the respondents thought that the current land laws defined 3D property rights clearly, while 58% thought that they did not. Perhaps better 3D visualization should be developed and employed.

### 1.1 3D Property Rights

The concept of 3D property rights may vary depending on the national legal system (Stoter, 2002). According to Paulsson (2007), it is necessary to look at the legislations of different countries that have implemented 3D property rights legislation in order to arrive at a

consensus for an exact definition. A common definition thus does not seem to exist. Hence, each researcher dealing with this term would choose his or her own stipulated definition or description.


### 2. Towards 3D Property Formation

Lately, the development of 3D cadastre registration are more on the technical part where researchers study on the process of adding 3D cadastre objects in the current cadastre data model and information, accessible amongst the Department of Survey and Mapping Malaysia, State Land and Mines Office and District Land Office. Unfortunately, the two stated database, which are Cadastral Data Management System (CDMS) and Computerized Land Registration System (CLRS) database works separately in different authorities and is still not in three-dimensional situation.

### 2.1 Ways to Achieve 3D Property Formation

In the way to achieve 3D property formation in Malaysia, we have to look into the issues below:

- 1. The Cost of Transition
- 2. The Necessity of Changes in the Land Related Legislation
- 3. Handling of Cadastral Procedure
- 4. Definition of Boundary
- 5. Management of 3D Property
- 6. Fire Protection and Insurance in 3D Property
- 7. Building Renovation Issues
- 8. Registration of 3D Property Rights
- 9. Technical Issues
- 10. Organizational Issues



**Figure 1:** Plan of the Land (Form B1)-(e-Cadastre)

### 2.2 Related Legal Documents

There are three main legal documents beside Document of Title and certified plan that related to 3D property type in Malaysia and as below:

- 11. National Land Code 1965 (Act 56)
- 12. Strata Title Act 1985 (Act 318)
- 13. Building and Common Property (Maintenance and Management) Act 2007 (Act 663)

#### 2.3 Document of Title

There are six types of title depending on town land, village land or country land, the size, which is more or less than ten acres, the term of years holding the land, and whether the land has been performed the final survey. Recently, the implementation of e-Cadastre Malaysia makes the format of Plan Of The Land (Form B1) in Document of Title simpler, however, it still maintain all necessary attributes information. Sample copy of Plan of The Land (Form B1) is shown in Figure 1 below.

Meanwhile, there are three types of title depending on different types of lands and areas under Strata Titles Act 1985 (Act 318). Sample copy of strata title is shown in Figure 2 below.




Figure 2: Strata title

### 2.4 Cadastral Map (Certified Plan)

The authenticated cadastral map for Malaysia is called Certified Plan (CP). There are three types of Certified Plan. Lately, the implementation of e-Cadastre Malaysia makes the format

of Certified Plan simpler, however, it still maintain the attributes information. Sample copy of land parcel Certified Plan is shown in Figure 3 below.

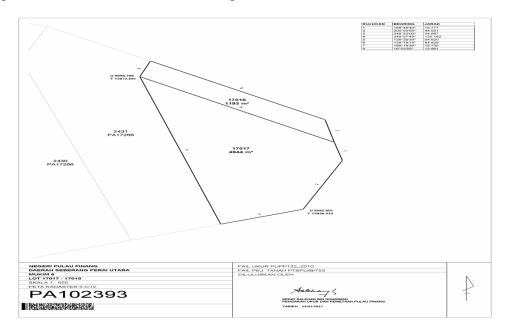


Figure 3: Land parcel Certified Plan

Secondly, the Certified Strata Plan which contains the parcel information like floor areas, parcel numbers, boundary dimensions where the buildings reside in a strata scheme and additional information on the height of the building, number of floors/levels and the strata parcels. However, there is no Certified Stratum Plan has been submitted until recently due to lack of knowledge on cadastral survey and registration of stratum objects.

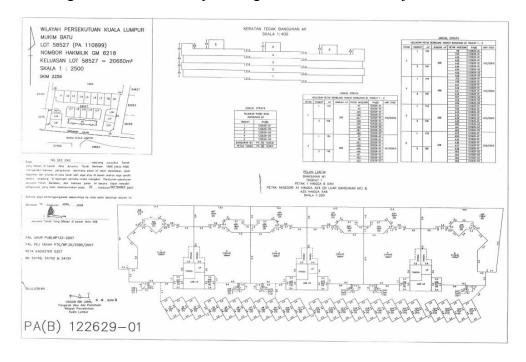


Figure 4: Certified Strata Plan

#### 3. Recommendations for Amendment

As has been mentioned in this study, the need of the introduction of 3D property formation exists in Malaysia, mainly in large cities. Therefore, we should look at the legal situations where 3D property formation can be relevant and what changes should be made to the current cadastral and land law in connection. Analysis of the Malaysian legislation allows us to state that it already provides for some elements of three-dimensional concerning property. The matter of ownership of these three dimensions has been very important concerning 3D property rights.

### 3.1 National Land Code 1965 (Act 56)

Section 51 of the Code stated that land could presently be classified as land above the shoreline, foreshore and seabed. New rules should be established due to the real need to be able to create 3D properties in certain cases. Therefore, new interpretation of three-dimensional property unit and three-dimensional property space should be given in section 5 and reads as follows:

"three-dimensional property unit" means a property unit which in its entirety is delimited both horizontally and vertically.

"three-dimensional property space" means a space included in a property unit other than a three-dimensional property unit and delimited both horizontally and vertically.

Later, a new classification of land should be proposed immediate after section 51(1) and reads as follows:

- (1A) For the purpose of this Code, land shall also be classified as follows:
  - (a) three-dimensional property unit; and
  - (b) three-dimensional property space

Chapter 4, section 75A of the Code permits the use of air space above State land and reserved land. The State Authority may in accordance approve the issue of a permit for a period not exceeding twenty-one years for the purpose of erecting, maintaining and occupying a structure on state land or reserved land, or over State land or reserved land as an adjunct to any structure on the adjoining land. Air space includes dimension above the ground surface for three-dimensional property unit and three-dimensional property space. Therefore, section 75A of the Code should be amended by adding a new paragraph right after second paragraph of the existing section and reads as follows:

From the aforesaid it follows that a structure, as a rule, also includes three-dimensional property unit and three-dimensional property space.

Section 92 of the Code stated the rights exercisable by any person or body to whom State land has been alienated under final title and it shall include, first, the right to subdivide or partition the land or building, or amalgamation it with other land or building, second, the right to effect transfers, leases, charges, surrenders, and any other dealings, and finally the right to dispose of the land or building, or any undivided share therein, by will. From the above mentioned, it is to propose a new subsection 3 to be added and reads as follow:

(3) The rights exercisable by any person or body to whom State land has been alienated under final title shall also include the rights for three-dimensional property unit and three-dimensional property space.

Lastly, section 92A of the Code interprets underground land as land that lies below the surfaces of the earth. Underground land includes dimension below the ground surface for three-dimensional property unit and three-dimensional property space. Therefore, this interpretation should be amended and the proposed wording reads as follows:

"underground land" means land which lies below the surfaces of the earth and that shall also includes three-dimensional property unit and threedimensional property space.

### **3.2 Strata Titles Act 1985 (Act 318)**

Section 6 of the Act stated that building having two or more storeys on alienated land held as one lot under the final title shall be capable of being subdivided into parcels. In addition, any land on the same lot shall also be capable of being subdivided into parcels each of which is to be held under a strata title or an accessory parcel. New rules should be established due to the real need for enabling the creation of 3D properties in certain cases. Therefore, new interpretation of three-dimensional property unit and three-dimensional property space should be given in section 4 and reads as follows:

"three-dimensional property unit" means a property unit which in its entirety is delimited both horizontally and vertically.

"three-dimensional property space" means a space included in a property unit other than a three-dimensional property unit and delimited both horizontally and vertically.

Soon, a new subsection 1B to be added to section 6 and reads as follow:

(1B) From the aforesaid it follows that a building or land, as a rule, also includes three-dimensional property unit and three-dimensional property space.

Section 43 of the Act stated the duties and powers of Management Corporation. New rules should be established due to the real need to enable the creation of 3D properties in certain cases. Therefore, section 43 of the Act should be amended by adding a new wording after subsection 8 and reads as follows:

(9) From the aforesaid it follows that the duties and powers, as a rule, also include in three-dimensional property unit and three-dimensional property space.

At the same time, section 44 of the Act illustrated by-laws for the regulation of a subdivided building or land. New rules also should be established due to the real need to be able to create 3D properties in certain cases. Therefore, section 44 of the Act should be amended by adding a new clause after subsection 7 and reads as follows:

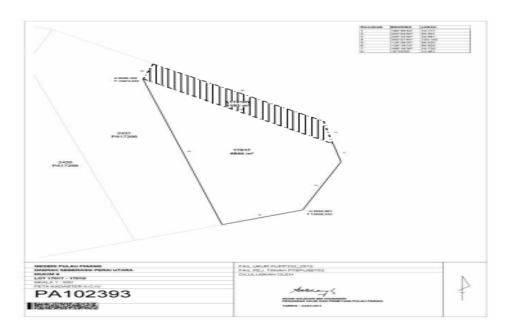
(8) From the aforesaid it follows that the by-laws, as a rule, also includes in three-dimensional property unit and three-dimensional property space.

# 3.3 Building and Common Property (Maintenance and Management) Act 2007 (Act 663)

Owing to the real need to be able to create 3D properties in certain cases, new interpretation of three-dimensional property unit and three-dimensional property space should be given in section 2 and reads as follows:

"three-dimensional property unit" means a property unit which in its entirety is delimited both horizontally and vertically.

"three-dimensional property space" means a space included in a property unit other than a three-dimensional property unit and delimited both horizontally and vertically.



**Figure 5:** Proposes land parcel Certified Plan (3D property)

Section 8 of the Act stated the powers of the Joint Management Body. New rules should be established due to enable the creation of 3D properties in certain cases. Therefore, section 8 of the Act should be amended by adding a new clause after subsection 5 and reads as follows:

(6) From the aforesaid it follows that the powers, as a rule, also include in three-dimensional property unit and three-dimensional property space.

Finally, section 14 of the Act illustrated house rules for the regulation of a subdivided building or land. New rules also should be established due to the real need to be able to create 3D properties in certain cases. Therefore, section 14 of the Act should be amended by adding a new clause after subsection 2 and reads as follows:

(3) From the aforesaid it follows that the house rules, as a rule, also includes in three-dimensional property unit and three-dimensional property space.

### 3.4 Certified plan

In this study, it is to propose a litter minor changes to the format of the land parcel Certified Plan where 3D property lot is indicated with backslash to the lot number (\ 17018 \). The 3D property boundaries are specified by the specific line type of points on a dotted dash line while the 3D property spaces are hatched and demarcated by a surface polygon. Sample copies of 3D property proposes land parcel Certified Plan are shown in Figure 5. For example, Lot 17018 is underground structure that dimension below ground surface, this underground structure can be car parks or retail shops or for the proposes of utilities such as tunnel can be considered as 3D properties, which different from other lots in the same development.

Meanwhile, it is also to propose some minor changes to the format of the Certified Strata Plan where 3D property parcel/3D property land parcel/3D property accessory parcel/3D property mezzanine floor is indicated with backslash to the parcel or land parcel or accessory parcel number (\ 1 \)/(\ L1 \)/(\ A1 \)). The 3D property boundaries are specified by the specific line type of points on a dotted dash line while the 3D property spaces are hatched and demarcated by a surface polygon. In addition, it is suggested that synoptic drawings, schematic drawings and detailed drawings in digital format to be attached to Department of Survey and Mapping Malaysia upon submission.

Sample copies of 3D property proposes Certified Strata Plan, synoptic drawings, schematic drawings and detailed drawings are shown in Figure 6, Figure 7, Figure 8 and Figure 9 respectively.

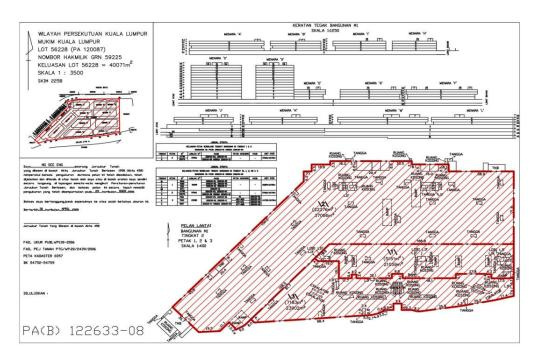
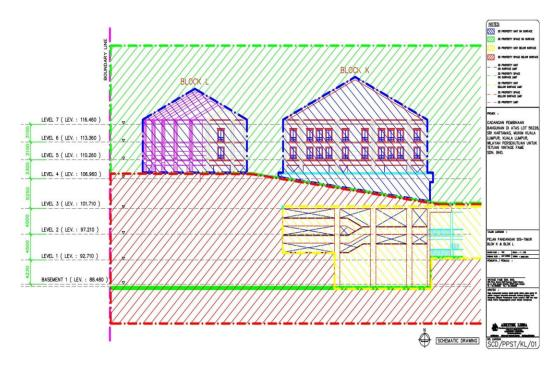


Figure 6: Proposes Certified Strata Plan (3D Property)



**Figure 7:** Proposes synoptic drawing (3D property)



**Figure 8:** Proposes schematic drawing (3D property)

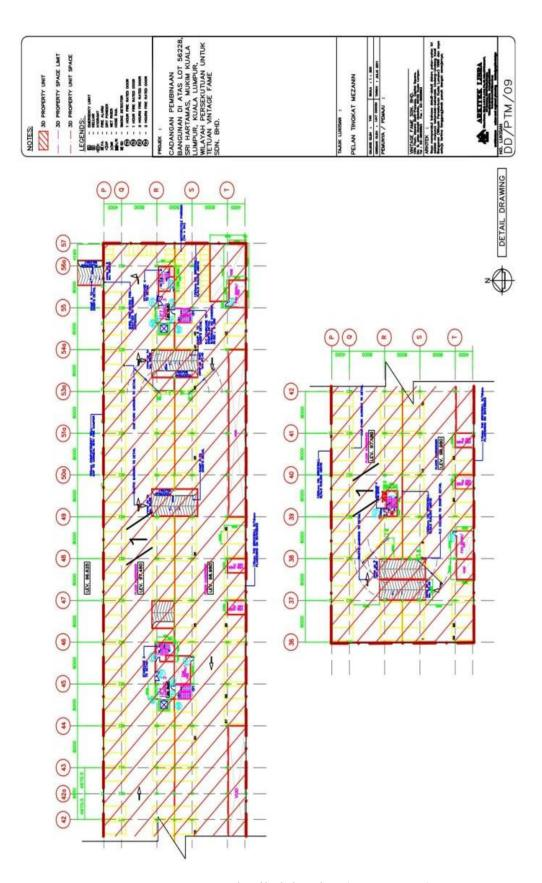


Figure 9: Proposes detailed drawing (3D property)

#### 3.5 Document of Title

In this study, it is to propose a few minor changes to the format of the form, where an additional to be added in the express conditions. The document of title involved are Form 5BK, Form 5CK, Form 11AK, Form 5DK, Form 5EK, Form 11BK, Form 4(K) and Form 4A(K). The way it is designed is as below:

#### **EXPRESS CONDITIONS**

"The land comprised in this title is:

(a) A three-dimensional property unit that in it is entirely is delimited both horizontally and vertically.

OR

(a) A three-dimensional property space included in a property unit other than a three-dimensional property unit and delimited both horizontal and vertically.

OR

(a) A traditional property unit that includes one or more three-dimensional property space.

OR

(a) A joint property unit that in a whole is distinct both horizontally and vertically.

OR

(a) A space contained in a traditional joint property unit and bound on both horizontally and vertically.

OR

(a) A traditional joint property unit that includes one or more three-dimensional joint property unit spaces.


OR

(a) A space of a building joint property unit or delimited both horizontally and vertically.


OR

(a) A real property as new construction or conversion of three-dimensional space."

Apart from the above-mentioned amendments on express conditions, the Plan Of The Land in Form B1 (for final title), Form B2 (for qualified title) and Plan Of Strata Title in Form S(K) should follow the format of Certified Plan that generated by Department of Survey and Mapping Malaysia. A 3D property Plan Of the Land in Form B1 and Form B2 is indicated with backslash to the lot number (\ \ 106 \).



**Figure 10:** Proposes Plan of the Land (3D property)



**Figure 11:** Proposes Plan of Strata Title (Form S(K)) (3D property)

#### 4. Conclusion

The main purpose of this paper was to try to come to the generalized concept of 3D property rights and to suggest the possibilities of the implementation of this concept into current cadastral and law practice in Malaysia as well as to identify possible problems emerging

in this connection and to suggest ways to solve them. In this respect, many legal, technical and organizational matters should be investigated. This study is forced on the legal issues, nevertheless, the overview of technical and organizational issues is provided for the comprehensive understanding of the problem in question.

In order to establish an information base of the whole system, two technical issues should be solved. One of them is the creation of the suitable data model for representing and managing 3D properties in the cadastral information system. The most optimal solution today is to use object-oriented approach. The second issue is the way to conduct 3D cadastral mapping. It should be carried out in carefully selected areas with the use of remote methods of data acquisition, which are most effective for that purpose nowadays. The resulting products are 3D models that can be visualized and thus provide a clear insight into the property rights associated with a particular 3D property.

#### 5. References

- 1. Building and Common Property (Maintenance and Management) Act (2007), Building and Common Property (Maintenance and Management) Act 2007 (Act 663). As at 5th January 2010.
- 2. National Land Code (1965), National Land Code (Act 56 of 1965) & Regulations. As at 20<sup>th</sup> January 2010.
- 3. Paulsson, J. (2007), 3D Property Rights-An Analysis of Key Factor Based on International Experience. Ph.D. Thesis. Royal Institute of Technology, Stockholm, Sweden.
- 4. Stoter, J. E. (2002), From 2D Parcels to 3D Registrations. 3D Cadastres: State-of-the-art. GIM International. February 2002.
- 5. Strata Titles Act (1985), Strata Titles Act 1985 (Act 318) & Rules and Order. As at 1<sup>st</sup> February 2010.